Archaeobotanical Evidence of Hazelnut (Corylus heterophylla, Betulaceae) Exploitation in the Neolithic Northern China

SAGE Open April-June 2019: 1–9 © The Author(s) 2019 DOI: 10.1177/2158244019858437 journals.sagepub.com/home/sgo



Pengfei Sheng¹, Xue Shang^{2,3}, Xinying Zhou², and Hongen Jiang³

Abstract

Hazelnut is an important nut food that was widely consumed throughout prehistory. Archaeologists frequently find the charred plant macrofossils of *Corylus* at archaeological sites throughout Eurasia. We present new records of charred Siberian hazelnut (*Corylus heterophylla*) that were recovered from the Beiniu site (109.32°E, 34.46°N) in Shaanxi Province, North West China, that are directly dated around 5,400 cal. yr BP. They are basic evidence that we use to reconstruct the early history of hazelnut use in the northern part of China. Our findings in China are much less abundant than the hazelnut remains recovered at archaeological sites in Europe and North America. We suggest that the hazelnuts deposited in the cultural layer of Beiniu site were not intentionally used as a fuel but rather were first broken and then consumed as food before their eventual charring in a refuse pit. These discoveries also contribute to our understanding of risk mitigation strategies in food production by ancient farmers in China.

Keywords

Corylus, nut foods, wild plant use, subsistence strategy, Neolithic China

Introduction

Archaeobotanists have long argued that hazelnut (*Corylus* spp.) is an important nut food partly because of its abundance and rich nutritional content (Alphan, Pala, Açkurt, & Yilmaz, 1997; Zohary & Hopf, 2012). Hazelnuts are by weight more than 60% fat (predominantly oleic acid), 15% protein, and 17% carbohydrate, and contain many other essential vitamins and minerals (U.S. Department of Agriculture, 2009). Moreover, the unique flavor of hazelnuts has made it famous in the modern food industry (Boccacci & Botta, 2009). Hazel trees are highly adaptable and widely distributed throughout the temperate regions of Europe, Asia, and North America (Erdogan & Mehlenbacher, 2002). The ubiquity and nutritional value of hazelnuts have inspired many anthropologists and archaeologists to reconstruct the early history of hazelnut use and processing (e.g., Cunningham, 2011; López-Dóriga, 2013).

The genus *Corylus*, a small deciduous shrub or small tree, which consists of nearly 20 species, belongs to the tribe Coryleae of the family Betulaceae (Zohary & Hopf, 2012). Because hazelnut pericarps are easily lignified, archaeologists often find large quantities of charred hazelnuts (*Corylus avellana*) at archaeological sites throughout Europe from

Mesolithic period to Bronze Age (Fairbairn, Kulakoglu, & Atici, 2014; Holst, 2010; Kubiak-Martens, 1999; Mithen, Finlay, Carruthers, Carter, & Ashmore, 2001; Peña-Chocarro et al., 2005; Regnell, 2012; Zvelebil, 1994). In North America, archaeologists have also recovered abundant hazelnut remains that show the long-term use of these nuts for various types of pre-Columbian cuisine (*Corylus cor*-

¹Department of Cultural Heritage and Museology, Fudan University, Shanghai, China

²Key Laboratory of Vertebrate Evolution and Human Origins of Chinese Academy of Sciences, Institute of Vertebrate Paleontology and Paleoanthropology, Chinese Academy of Sciences, Beijing, China ³Department of Archaeology and Anthropology, University of Chinese Academy of Sciences, Beijing, China

Corresponding Authors:

Hongen Jiang, Department of Archaeology and Anthropology, University of Chinese Academy of Sciences, 19A Yuquan Rd. Beijing, China. Email: jianghongen@ucas.ac.cn

Xinying Zhou, Key Laboratory of Vertebrate Evolution and Human Origins of Chinese Academy of Sciences, Institute of Vertebrate Paleontology and Paleoanthropology, Chinese Academy of Sciences, 142 Xizhimenwai St., Beijing 100044, China. Email: zhouxinying@ivpp.ac.cn

Creative Commons CC BY: This article is distributed under the terms of the Creative Commons Attribution 4.0 License (http://www.creativecommons.org/licenses/by/4.0/) which permits any use, reproduction and distribution of the work without further permission provided the original work is attributed as specified on the SAGE and Open Access pages (https://us.sagepub.com/en-us/nam/open-access-at-sage).

Table 1. Archaeobotanical Findings of Corylus in the Neolithic China.

| No. in Figure I | Site | Province | Geographic coordinates | ¹⁴ C dating (materials) | Preserve conditior | n Position | References |
|--------------------|--------------|----------|---------------------------|---------------------------------------|---------------------------|----------------------------|--|
| 5 | Cishan | Hebei | 114.12°E, 36.57°N | 7,355 ± 100 BP (charcoal) | One broken shell | Cultural layers in T68 | Sun et al. (1981); Lu et al. (2009) |
| 6 | Shigu | Henan | 113.67°E, 34.15°N | 7,010 \pm 85 BP (charcoal) | Shells, number unclear | Pits (H162; H230; H274) | Guo and Chen (1987) |
| 2 | Chahai | Liaoning | 121.13°E, 42.18°N | 6,785 ± 35 BP (charcoal) | One broken shell | No. 53 House | Wang et al. (2012); Liaoning Provincial Institute of Archaeology (2012) |
| I | Xinle | Liaoning | 123.42°E, 41.85°N | 6,200 ± 30 BP (charcoal) | Shells, number unclear | No. 2 House | Yu (1985) |
| 8 | Banpo | Shaanxi | 109.05°E, 34.27°N | 5,740 ± 105 BP (charcoal) | Shells, number unclear | Cultural layers | Shi (1963); Zhang et al. (2013) |
| 10 | Gongjiachuan | Gansu | 108.07°E, 35.27°N | About 6,500 BP | One broken shell | Cultural layers | Zhou et al. (2011) |
| 7 | Beiniu | Shaanxi | 109.32°E, 34.46°N | 4,650 ± 30 BP (hazelnut) | Shells, number unclear | Cultural layers | Present study |
| 4 | Baishicun | Shandong | 121.32°E, 37.53°N | About 5,700- 5,000 BP | Shells, number unclear | Cultural layer | Wang and Wu (2000) |
| 11 | Wujiapo | Gansu | 108.00°E, 35.25°N | About 5,500 BP | One broken shell | Cultural layers | Zhou et al. (2011) |
| 13 | Xishanping | Gansu | 105.53°E, 34.55°N | 4,430 ± 35 BP (charcoal) | Shells, number unclear | Cultural layers | Li et al. (2007) |
| 12 | Houguanzhai | Gansu | 107.58°E, 34.68°N | 4,230 ± 60 BP (charcoal) | Shells, number unclear | Cultural layers | Zhou et al. (2011) |
| 9 | Yuergua | Gansu | 108.18°E, 35.67°N | About 4,000 BP | One broken shell | Cultural layers | Zhou et al. (2011) |
| 14 | Mozuizi | Gansu | 102.65°E, 37.78°N | $3,750 \pm 35$ BP (millet seeds) | Three broken shells | Cultural layers | Zhou et al. (2016) |
| 3 | Chengzishan | Liaoning | 119.47°E, 41.03°N | 3,360 ± 70 BP (charcoal) | Two broken shells | Cultural layers | Zhao et al. (2011) |

nuta var. *californica*) by indigenous during the pre-Columbian period (Fine, Misiewicz, Chavez, & Cuthrell, 2013).

Although evidence for hazelnuts is common in Eurasia and North America, archaeologists working in China have only recovered hazelnuts from 13 Neolithic sites (see Table 1 and Figure 1). Perhaps the best collection of hazelnut shells comes from the large Neolithic village of Banpo (~6,000 cal. BP). Research there suggests that hazelnuts were an important nut food (Shi, 1963). Furthermore, based on pollen analyses in North China, hazel trees were abundant in natural vegetation during the mid–late Holocene (e.g., Jiang, Yang, & Cheng, 2014; Zhou et al., 2014). Despite these promising lines of evidence, no systematic analysis of hazelnut macrobotanical remains has yet been done in China.

During the last few decades, many archaeobotanical studies have examined the origin of cereal cultivation in the Neolithic China (e.g., Lu et al., 2009; Zhao, 2011), leaving hazelnut overlooked. According to historical records, hazelnut was a valued nut food by the ancient Chinese. For example, Chinese literature sources, including the *Shi Jing* and the *Zuo Zhuan*, recorded that hazelnuts were not only used as conventional foods but also served as a luxury ritual offering to the ancestors in the northern part of China during the late Bronze Age (Anderson, 1988; Wang, 2007). Systematic investigation of charred hazelnut remains discovered from the archaeological sites is necessary to reconstruct the history of hazelnut use in China.

Here, we present a brief discussion of new archaeobotanical records of hazelnut discovered from the Beiniu site in the Wei river basin, Shaanxi Province, North West China, that has been directly radiocarbon dated to around 5,400 cal. yr BP. These new data can help us better understand the longterm interaction between early food producers and hazelnuts in the Neolithic China (Figure 1).

Archaeological Background

The Beiniu site (109.32°E, 34.46°N), covering an area of 200,000 m², is located in the Lintong County of Shaanxi Province, near the southern bank of the Wei River (Sun et al., 2006; Figure 1). The region is characterized by a typical temperate monsoonal climate covered by deciduous broad-leaved forest. The salvage excavation of Beiniu site was conducted by the Shaanxi Provincial Institute of Archaeology and reported in 2006. The excavations produced a number of archaeological finds, including houses, pits and kiln, crushed red painted and gray pottery containers, stone and bone tools, as well as pottery ornaments (Sun et al., 2006). Most of the

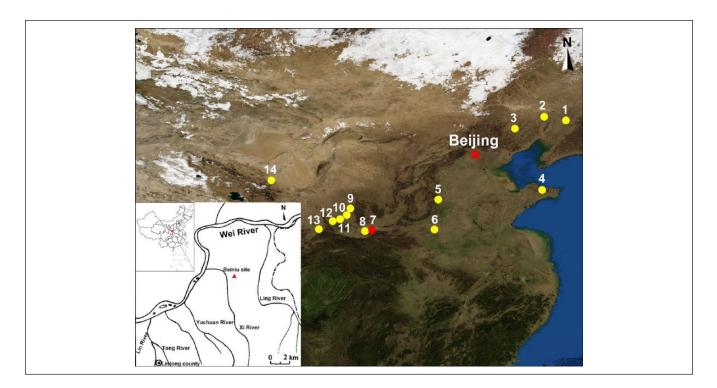


Figure 1. The locations of the archaeological sites where ancient hazelnut shells were recovered in the northern part of China. Source. The map was drawn using imagery from NASA Blue Marble: Next Generation satellite imagery, originally produced Reto Stockli and obtained from NASA's Earth Observatory (NASA Goddard Space Flight Center), http://earthobservatory.nasa.gov/Features/BlueMarble/. Note. NASA = National Aeronautics and Space Administration.

archaeological findings showed that the Beiniu site was related to the Miaodigou culture (5,600-4,900 BP) in the Wei River basin during the middle period of Holocene.

The western part of the Beiniu site is occupied by a modern village. The southern and northern parts of the site have been destroyed. Only the eastern part is left with a natural ravine, about 100 m wide and 5 m deep contained ancient cultural remains. We selected off a 3-m profile with continuous cultural sediment layers in the eastern portion of the Beiniu site for charcoal and archaeobotanical studies to expand our current understanding of the paleoenvironment and subsistence economy in this area during the Neolithic (Sun et al., 2016; Yang et al., 2016). Thirteen floatation samples (about 40 L in each sample) were collected from the loess section (Yang et al., 2016). According to the color and lithologic features of that section, eight layers were observed (Figure 2):

- 1. 0~10 cm: modern cultivation layer, containing grassroots;
- 2. 10~50 cm: yellowish unconsolidated loess;
- 3. 50~70 cm: blackish cultural layer, containing many charcoal fragments and pottery pieces;
- 4. 70~100 cm: brownish cultural layer, containing a few charcoal fragments and pottery pieces;
- 5. 100~200 cm: blackish cultural layer;
- 6. 200~210 cm: brownish cultural layer;

- 7. 210~280 cm: blackish cultural layer;
- 280~300 cm: yellowish unconsolidated loess (Sun et al., 2016).

Based on the study of the ancient wood charcoal discovered from the loess sections in the eastern part of the Beiniu site, 15 different plants were identified (Sun et al., 2016). *Quercus* sp. and *Pinus* sp. are the highest in abundance, while *Cyclobalanopsis* sp., *Platycarya* sp., and *Zelkova* sp. are lower in abundance. *Castanopsis* sp., *Cyclobalanopsis* sp., also appear in the charcoal assemblages. In addition, charred millet (*Setaria italica* and *Panicum miliaceum*) and rice (*Oryza sativa*) seeds were also unearthed from those cultural layers (Yang et al., 2016). Previous radiocarbon dating information showed that the sediment of the Beiniu loess section was deposited between 6,400 and 4,100 cal. yr BP (Sun et al., 2016; Yang et al., 2016) (see Figure 2 and Table 2). However, there are two substantially older dates that overlie two younger dates.

Materials and Methods

Fragments of charred hazelnut shells were collected from the soil sample No. BN-11 by water floatation (Figure 2). One of them is well preserved, while the others are small fragments with less morphological characters (Figures 3 and 4). To determine the real ages of the hazelnut specimens, a small




Figure 2. (a) and (b) Profile of the Beiniu loess section and slice sampling for charred plant remains (photographed by Dr. Xinying Zhou) (redrawn after Yang et al., 2016); ancient hazelnut specimens found in slice sample (BN-11) of the Beiniu loess section (red arrow).

Table 2. Radiocarbon Dating Information of Beiniu Loess Section.

| Lab code | Depth (cm) | Sample type | Radiocarbon age (¹⁴ C yr BP) | Calibrated age (cal. yr BP, 2σ) | Sample code | References |
|-------------|------------|----------------------|---|---|-------------|--------------------|
| OZM477 | 40-60 | Common millet seeds | 4,110 ± 40 | 4,521-4,730 | BN-I | Yang et al. (2016) |
| OZM478 | 120-140 | Foxtail millet seeds | 4,540 \pm 50 | 5,040-5,323 | BN-5 | Yang et al. (2016) |
| OZM479 | 180-200 | Rice seeds | 3,770 ± 35 | 4,073-4,244 | BN-8 | Yang et al. (2016) |
| OZM480 | 220-240 | Foxtail millet seeds | 3,820 ± 45 | 4,138-4,360 | BN-10 | Yang et al. 2016 |
| Beta-511151 | 240-260 | Hazelnut shell | 4,650 \pm 30 | 5,466-5,345 | BN-11 | Present study |
| OZM481 | 280-300 | Foxtail millet seeds | 5,450 ± 70 | 6,172-6,400 | BN-13 | Yang et al. (2016) |

chip of hazelnut specimen was sent to Beta Analytic, Inc., Miami, Florida, USA, for radiocarbon dating and then calibrated using the IntCal 13 calibration curve (Reimer et al., 2013) and OxCal v4.3.2 (http://c14.arch.ox.ac.uk/oxcal. html).

Morphological and anatomical characters of the ancient hazelnut samples were observed under a Nikon SMZ1000 stereomicroscope in the Institute of Vertebrate Paleontology and Paleoanthropology, Chinese Academy of Sciences (CAS), Beijing. For comparative studies, different types of hazelnuts were obtained from the Peking (PE) Herbarium, Institute of Botany, Chinese Academy of Sciences. Plant nomenclature follows the revised English version of *Flora of China* (http://www.efloras.org/flora_page.aspx?flora_id=2).

The botanical terms used in the description are from the published reference works of Fairbairn et al. (2014). As there are only two species of hazelnut which have natural distributions around the Beiniu site nowadays, the Siberian hazelnut (*C. heterophylla*) and Manchurian hazelnut (*Corylus mandshurica*), shells of above two modern hazelnuts (*C. heterophylla*, n = 30; *C. mandshurica*, n = 30) were selected for morphometric measurement. We measured the inclined angle between the plane of the vertex, the epicarp, and the thickness of pericarp.

The Siberian hazelnut (*C. heterophylla*) and Manchurian hazelnut (*C. mandshurica*) share similar an ecotope (Huo, Ma, Li, Zhao, & Wang, 2016; Li & Skvortsov, 1999). However, there are several differences between their

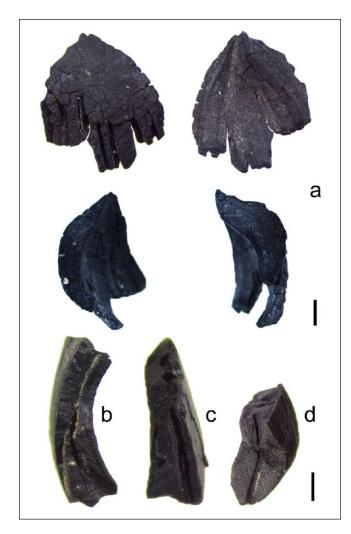


Figure 3. The charred hazelnut shells recovered from the Beiniu site; Scale bar of a = 1.5 mm; Scale bar of b, c, d = 1.0 mm, photographed by Dr. Pengfei Sheng.




Figure 4. Line drawing of the well-preserved charred hazelnut shell (prepared by Ms. Yumeng Qu).

morphology. The Siberian hazelnut is a little compressed in shape with a thicker pericarp 1.35 to 3.21 mm (2.00 \pm

0.44 mm), while its apex is blunt, and tapered into a dull tip (Figure 5). On the contrary, the shell of Manchurian hazelnut is conical in shape with a relative thin nutshell 0.82 to 1.48 mm (1.18 \pm 0.17 mm), while its apex tapers into a pointed tip (Figure 6). Accordingly, the hazelnut specimens recovered from the Beiniu site are more similar to *C. heterophylla*. The measurement of the two modern hazelnut species is summarized in Supplementary Table 1 and plotted in Figure 7. The angle between the plane of the vertex of *C. mandshurica* ranges from 32° and 53° (43° \pm 4.85°, n = 30), while the one in *C. heterophylla* is 5° to 28° (17° \pm 7.16°, n = 30).

Results

Radiocarbon Dating

The Accelerator Mass Spectrometry (AMS) date for charred hazelnut shell unearthed from the Beiniu site is shown in Table 2. The date was determined to range from about 5,500 to 5,300 cal. yr BP, which fits well with the estimated age of the cultural layers.

Measurements and Identification

In total, four charred hazelnut macrofossils were discovered from the soil sample of BN-11. One of the four specimens is a well-preserved charred hazelnut with a dark black and deformed rough outer surface. Transversal and longitudinal fissures appear on the surfaces of the perianth. Many parallels and longitudinal voids are left by vascular bundles in the nutshell. Several fissures appear on the inner pericarp, which are rough and discontinuous at the edges. The profile of the nutshell sample shows that the pericarp has been slightly laterally compressed and tapers to a blunt end at the top. Several fissures also appear in profile. In addition, there are some voids left by the vascular veins across the perianth in the other three hazelnut fragments.

The angle between the plane of the vertex and epicarp of the one well-preserved hazelnut shell discovered at the Beiniu site is 18° and the pericarp is 1.82 mm thick. The other three fragments are 1.84, 1.95, and 1.98 mm thick, respectively (Figure 7). Based on the evidence of shape, thickness, and angle, we tentatively identify our four ancient fragments of nutshell as Siberian hazelnut (*C. heterophylla*).

Discussion and Conclusion

The charred hazelnut specimens found at the Beiniu site provide direct evidence for the use of *C. heterophylla* by the ancient peoples in the northern part of China approximately 5,400 cal. yr BP. Siberian hazelnuts are rich in fat and have a robust and intense hazelnut taste, providing a nutrient rich mix of carbohydrates, soluble protein, and vitamins (Tian



Figure 5. Shell of the modern Siberian hazelnut (Corylus heterophylla); scale bar = 3 mm, photographed by Dr. Zhenwei Qiu.



Figure 6. Shell of the modern Manchurian hazelnut (Corylus mandshurica); scale bar = 3 mm, photographed by Dr. Pengfei Sheng.

et al., 2012). Even until, *C. heterophylla* are often regarded as one of the most important hazelnut species frequently found in the northern part of China (Zhang et al., 2005). The discovery of the charred shell fragments in the Beiniu site indicates that the indigenous people in North China used Siberian hazelnut since the middle period of Neolithic.

Scholars have recently suggested that the fire alteration marks on carbonized modern hazelnut specimens (*C. avellana*) can be used to understand the taphonomy of charred hazelnuts at ancient sites and reveal more information regarding the use and processing methods of hazelnuts by ancient peoples (López-Dóriga, 2013). Due to the small

number of hazelnuts discovered at the Beiniu site, our default assumption was that these hazelnuts are incidental—In other words, when ancient humans collected hazel woods and branches as fuel, they incidentally burned, broke, and deposited hazelnuts at the archaeological site. However, according to recent studies of the charcoal wood at the Beiniu site, they found no evidence of *Corylus* wood (Sun et al., 2016), indicating that these hazelnuts were most likely intentionally brought to the site.

According to recent experimental work, if the nutshell was charred before the outer shell is broken, then the surface of charred shell fragments would be smooth (López-Dóriga,

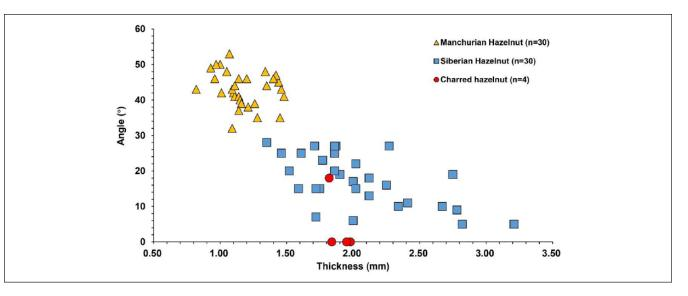


Figure 7. The angle between the plane of the vertex and epicarp, as well as the thickness of the pericarp of the modern Siberian hazelnut (*Corylus heterophylla*), Manchurian hazelnut (*Corylus mandshurica*), and ancient hazelnuts recovered from the Beiniu site.

2013). Our specimens instead do not have a smooth surface, indicating that they were first broken, and likely consumed, and then burned as fuel. The outer skin of the pericarp of the well-preserved hazelnut recovered from the Beiniu site is rough and deformed. The others are attached to the inner woody part of the nutshell with a number of transversal and longitudinal fissures. Moreover, there are also several transversal and longitudinal deep cracks across the inner wooden pericarp. The edge surfaces of nutshell fragments are also relatively rough and discontinuous. The existence of these fissures and the rough surface of the pericarp suggests that the hazelnut was broken before it was charred. One possible scenario is that people collected hazelnut and crushed them food, then discard the shell into the kitchen midden, and then burned the midden. Regardless, given these lines of evidence, we do not believe that the Siberian hazelnuts were incidentally included in wood collected for fuel.

Over the past several decades, archaeologists have found 13 sites with hazelnuts in the northern part of China that range from the early Neolithic to Bronze Age. It indicates that ancient peoples in this region were quite knowledgeable about the value of hazelnuts. In addition, various edible nut remains, such as acorn (Quercus and Cyclobalanopsis), water chestnut (Trapa sp.), walnut (Juglans mandshurica), have also been uncovered from a number of sites in the northern part of China (e.g., Dong, 1995; Hosoya, 2011; Kong & Du, 1985; Liu & Kong, 2007; Liu et al., 2014; L. Liu et al., 2010; Yang et al., 2009; Zhao & Zhang, 2009). It is reasonable to believe that Neolithic people acquired various nut resources in this area. In consideration of the archaeological hazelnut remains in China were small in terms of the number recovered, it suggests that hazelnuts were only a supplementary food for ancient peoples.

Based on extant studies, mixed rice and millet faming appeared around the Beiniu site in the Wei river basin since the middle period of the Holocene (He et al., 2017). Besides, dry-land agricultural economy in this area was vulnerable to the fluctuating monsoonal climate during the mid–late Holocene (Zhou et al., 2011). Our findings suggested that hazelnut foods played an important role in the diet of Beiniu peoples during seasonal food shortage, even famine. All the hazelnut remains discovered in the northern part of China show that early farmers had continuously collected and made use of hazelnuts as a kind of risk management approach, even under the wide acceptance of millet agriculture during the middle and late periods of Holocene.

Acknowledgments

The authors are grateful to the NSFC (41672171, 41371003, 41471167) and China Postdoctoral Science Foundation Grant (2018M641902) for financial support National Natural Science Fundation of China (NSFC). We are also thankful to Dr. Zhenwei Qiu in National Museum of China for providing related pictures of modern hazelnut specimens, Ms. Yumeng Qu in Renmin University for line drawing, and Dr. Michael Storozum in Fudan University for English correction.

Declaration of Conflicting Interests

The author(s) declared no potential conflicts of interest with respect to the research, authorship, and/or publication of this article.

Funding

The author(s) disclosed receipt of the following financial support for the research, authorship, and/or publication of this article: This research was funded by the National Natural Science Foundation of China (No. 41672171, 41371003, 41471167) and China Postdoctoral Science Foundation Grant (No. 2018M641902).

Supplemental Material

Supplemental material for this article is available online.

ORCID iD

Xinying Zhou D https://orcid.org/0000-0002-7340-2882

References

- Alphan, E., Pala, M., Açkurt, F., & Yilmaz, T. (1997). Nutritional composition of hazelnuts and its effects on glucose and lipid metabolism. *Acta Horticulturae*, 445, 305-310.
- Anderson, E. N. (1988). *The food of China*. New Haven, CT: Yale University Press.
- Boccacci, P., & Botta, R. (2009). Investigating the origin of hazelnut (*Corylus avellana* L.) cultivars using chloroplast microsatellites. *Genetic Resources and Crop Evolution*, 56, 851-859.
- Cunningham, P. (2011). Caching your savings: The use of small-scale storage in European prehistory. *Journal of Anthropological Archaeology*, 30, 135-144.
- Dong, Y. L. (1995). Identification of the plant remains recovered from Shuiquan site, Jia County, Henan Province. Acta Archaeologica Sinica, 1, 76-77. (In Chinese)
- Erdogan, V., & Mehlenbacher, S. A. (2002). Phylogenetic analysis of hazelnut species (*Corylus*, Corylaceae) based on morphology and phenology. *Ot Sistematik Botanik Dergisi*, 9, 83-100.
- Fairbairn, A., Kulakoglu, F., & Atici, L. (2014). Archaeobotanical evidence for trade in hazelnut (*Corylus* sp.) at Middle Bronze Age Kultepe (c. 1950–1830 B.C.), Kayseri Province, Turkey. *Vegetation History and Archaeobotany*, 23, 167-174.
- Fine, P. V. A., Misiewicz, T. M., Chavez, A. S., & Cuthrell, R. Q. (2013). Population genetic structure of California hazelnut, an important food source for people in Quiroste valley in the Late Holocene. *California Archaeology*, 5, 353-370.
- Guo, T. S., & Chen, J. S. (1987). The excavation of Shigu Site at Chang'ge in Henan Province. *Huaxia Archaeology*, 1, 3-125. (In Chinese)
- He, K., Lu, H., Zhang, J., Wang, C., & Huan, X. (2017). Prehistoric evolution of the dualistic structure mixed rice and millet farming in China. *The Holocene*, 27, 1885-1898. doi:10.1177/0959683617708455
- Holst, D. (2010). Hazelnut economy of early Holocene huntergatherers: A case study from Mesolithic Duvensee, Northern Germany. *Journal of Archaeological Science*, 37, 2871-2880.
- Hosoya, L. A. (2011). Staple or famine food? Ethnographic and archaeological approaches to nut processing in East Asian prehistory. Archaeological and Anthropological Sciences, 3, 7-17.
- Huo, H. L., Ma, Q. H., Li, J. J., Zhao, T. T., & Wang, G. X. (2016). Study on the distribution Corylus L. in China and the climate evaluation of the suitable areas. *Journal of Plant Genetic Researches*, 17, 801-808. (In Chinese)
- Jiang, W. Y., Yang, X. X., & Cheng, Y. F. (2014). Spatial patterns of vegetation and climate on the Chinese Loess plateau since the last glacial maximum. *Quaternary International*, 334-335, 52-60.
- Kong, Z. C., & Du, N. Q. (1985). The brief report of the analysis of plant remains recovered from the Xinglonggou site, Aohan County, Inner Mongolia Autonomous Region. *Archaeology*, 10, 873-874. (In Chinese)

- Kubiak-Martens, L. (1999). The plant food component of the diet at the late Mesolithic (Ertebolle) settlement at Tybrind Vig, Denmark. *Vegetation History and Archaeobotany*, 8, 117-127.
- Li, P. Q., & Skvortsov, A. K. (1999). Betulaceae. In Z. Y. Wu, P. H. Raven, & D. Y. Hong (Eds.), *Flora of China* (Vol. 4, pp. 286-289). Beijing, China: Science Press; St. Louis: Missouri Botanical Garden Press.
- Li, X. Q., Zhou, X. Y., Zhou, J., Dodson, J., Zhang, H. B., & Shang, X. (2007). The earliest archaeobiological evidence of the broadening agriculture in China recorded at Xishanping site in Gansu Province. *Science in China, Series D: Earth Sciences*, 50, 1707-1714.
- Liaoning Provincial Institute of Archaeology. (2012). *Excavation* report of the Chahai Neolithic settlement site. Beijing, China: Cultural Relics Publishing House. (In Chinese)
- Liu, C. J., & Kong, Z. C. (2007). Plant remains unearthed from the Beifudi. In H. Z. Duan (Ed.), *Beifudi: A prehistoric site in the Yi River Valley* (pp. 344-345). Beijing, China: Cultural Relics Publishing House. (In Chinese)
- Liu, L., Chen, X. C., & Shi, J. M. (2014). Use-wear and starch analysis of grinding stones dating to the Cishan culture unearthed at Niubiziwan, Wuxiang County, Shanxi Province. *Archaeology* and Cultural Relics, 3, 109-118. (In Chinese)
- Liu, L., Field, J., Fullagar, R., Bestel, S., Chen, X., & Ma, X. (2010). What did grinding stones grind? New light on early Neolithic subsistence economy in the Middle Yellow River Valley, China. *Antiquity*, 84, 816-833.
- López-Dóriga, I. L. (2013). An experimental approach to the taphonomic study of charred hazelnut remains in archaeological deposits. Archaeological and Anthropological Sciences, 7, 39-45.
- Lu, H., Zhang, J., Liu, K. B., Wu, N., Li, Y., Zhou, K., ... Quan, L. (2009). Earliest domestication of common millet (*Panicum* miliaceum) in East Asia extended to 10,000 years ago. *Proceedings of the National Academy of Sciences of the United* States of America, 106, 7367-7372.
- Mithen, S., Finlay, N., Carruthers, W., Carter, S., & Ashmore, P. (2001). Plant use in the Mesolithic: Evidence from Staosnaig, Isle of Colonsay, Scotland. *Journal of Archaeological Science*, 28, 223-234.
- Peña-Chocarro, L., Peña, L. Z., Gazólaz, J. G., Morales, M. G., Sesma, J. S., & Straus, L. G. (2005). The spread of agriculture in northern Iberia: New archaeobotanical data from El Mirón cave (Cantabria) and the open-air site of Los Cascajos (Navarra). *Vegetation History and Archaeobotany*, 14, 268-278.
- Regnell, M. (2012). Plant subsistence and environment at the Mesolithic site Tågerup, southern Sweden: New insights on the "nut age." Vegetation History and Archaeobotany, 21, 1-16.
- Reimer, P. J., Bard, E., Bayliss, A., Beck, J. W., Blackwell, P. G., Bronk Ramsey, C., . . . van der Plicht, J. (2013). IntCal13 and Marine13 radiocarbon age calibration curves 0-50,000 years cal BP. *Radiocarbon*, 55, 1869-1887.
- Shi, X. B. (1963). *The Neolithic village at Pan P'o, Sian*. Beijing, China: Cultural Relics Publishing House. (In Chinese)
- Sun, D. H., Liu, Y., & Chen, G. T. (1981). The Cishan site in Wu'an, Hebei Province. *Acta Archaeologia Sinica*, *3*, 303-338. (In Chinese)
- Sun, N., Li, X., Dodson, J., Zhou, X., Zhao, K., & Yang, Q. (2016). The quantitative reconstruction of temperature and precipitation in the Guanzhong basin of the southern Loess plateau between 6200 BP and 5600 BP. *The Holocene*, 26, 1200-1207.

- Sun, T. S., Gao, M. T., Du, Y. W., Zhang, J. F. & Guo, Q. (2006). A brief report of excavation of the Beiniu site at Lingkou town in Lintong, Shaanxi. *Archaeology and Cultural Relics*, *3*, 15-28. (In Chinese)
- Tian, W. H., Liang, L. S., & Wang, G. X. (2012). Nutrient composition analysis of hazelnut kernel from different varieties. *Food Science and Technology*, 33, 265-269. (In Chinese)
- U.S. Department of Agriculture. (2009). *National nutrition database for standard reference, release 22.* Springfield, VA: National Technical Information Service, U.S. Department of Agriculture.
- Wang, X. P. (2007). The study of food rules and regulations of Zhouli (Doctoral thesis). Yangzhou University, China. (In Chinese)
- Wang, X. P., & Wu, H. T. (2000). The report of archaeological excavation at the Baishicun site, Yantai. In W.M. Yan & X.
 P. Wang (Eds.), *Archaeology on the Jiaodong Peninsula* (pp. 28-95). Beijing, China: Cultural Relics Publishing House. (In Chinese)
- Wang, Y. Q., Wu, W. W., Xin, Y., Jin, G. Y., & Wang, H. Y. (2012). Research on the carbonized plant in Chahai site, Fuxin, Liaoning. *Northern Cultural Relics*, 4, 13-18. (In Chinese)
- Yang, Q., Li, X., Zhou, X., Zhao, K., & Sun, N. (2016). Summer precipitation reconstructed quantitatively using a mid Holocene δ^{13} C common millet record from Guanzhong Basin, Northern China. *Climate of the Past, 12, 2229-2240.*
- Yang, X. Y., Yu, J. C., Lu, H. Y., Cui, T., Guo, J., & Ge, Q. (2009). Starch grain analysis reveals function of grinding stone tools at Shangzhai site, Beijing. *Science in China, Series D: Earth Sciences*, 52, 1164-1171. (In Chinese)
- Yu, C. Y. (1985). The second excavation of the Neolithic site at Xinle in Shenyang. *Acta Archaeologica Sinica*, 2, 209-222. (In Chinese)
- Zhang, Y. H., Liu, L., Liang, W. J., & Zhang, Y. M. (2005). China fruit's monograph-chestnut and hazelnut volume. Beijing: China Forestry Publishing House. (In Chinese)
- Zhang, X. L., Qiu, S. H., Zhong, J., Lu, X. F., Zhao, X. P., Fan, W. Q., . . . Guo, Y. Q. (2013). The discussion of the age of Yangshao culture. *Archaeology*, 11, 84-104. (In Chinese)
- Zhao, K. L., Li, X. Q., Zhou, X. Y., & Sun, N. (2011). Agricultural activities and its impact on the environment in lower Xiajiadian culture period of the Chengzishan site, west Liaoning Province. *Quaternary Sciences*, 31, 8-15. (In Chinese)

- Zhao, Z. J. (2011). New archaeobotanic data for the study of the origins of agriculture in China. *Current Anthropology*, 52, S295-S306.
- Zhao, Z. J., & Zhang, J. Z. (2009). Flotation results from the Jiahu site, Wuyang County of Henan. *Archaeology*, 8, 84-93. (In Chinese)
- Zhou, X. Y., Li, X. Q., Dodson, J., Yang, S. L., Long, H., Zhao, K. L., . . . Zhao, C. (2014). Zonal vegetation change in the Chinese Loess Plateau since MIS 3. *Palaeogeography*, *Palaeoclimatology*, *Palaeoecology*, 404(12), 89-96.
- Zhou, X. Y., Li, X. Q., Dodson, J., & Zhao, K. L. (2016). Rapid agricultural transformation in the prehistoric Hexi corridor, China. *Quaternary International*, 426(28), 33-41.
- Zhou, X. Y., Li, X. Q., Zhao, K. L., Dodson, J., Sun, N., & Yang, Q. (2011). Early agricultural development and environmental effects in the Neolithic Longdong basin (Eastern Gansu). *Chinese Science Bulletin*, 56, 318-326. (In Chinese)
- Zohary, D., & Hopf, M. (2012). Domestication of plants in the old world: The origin and spread of cultivated plants in West Asia, Europe, and the Nile Valley (3rd ed.). New York, NY: Oxford University Press.
- Zvelebil, M. (1994). Plant use in the Mesolithic and its role in the transition to farming. *Proceedings of the Prehistoric Society*, 60, 35-74.

Author Biographies

Pengfei Sheng is a postdoc fellow of archaeobotany and bioarchaeology at the Fudan University in Shanghai. His research interests are in paleoethnobotany and millet agriculture in Neolithic China.

Xue Shang is an associate professor of archaeobotany and palynology at the University of Chinese Academy of Sciences in Beijing. Her research interests are in dryland agriculture in the northern part of China.

Xinying Zhou is an associate research fellow at the Institute of Vertebrate Paleontology and Paleoanthropology, Chinese Academy of Sciences in Beijing. His research interests are in agricultural adaptation and environmenal archaeology in China.

Hongen Jiang is a professor of paleoethnobotany at the University of Chinese Academy of Sciences in Beijing. His research interests are in paleoethnobotany and botany in Xinjiang.